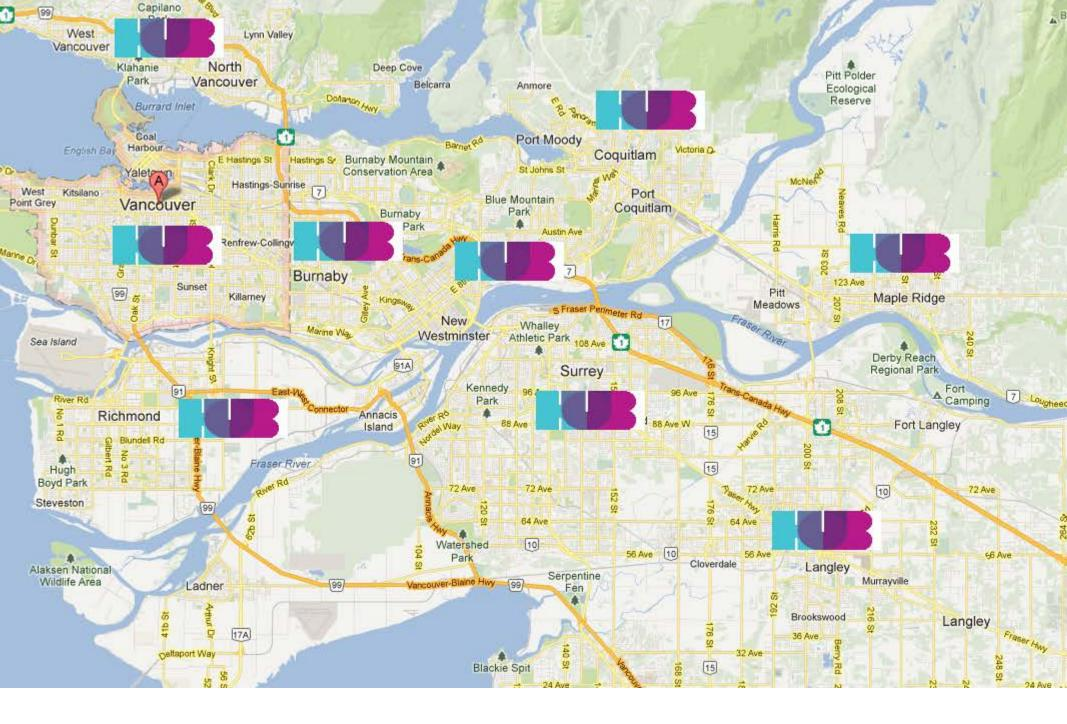
All Ages and Abilities Bike Routes

City of North Vancouver Council – June 24, 2013









Why Don't People Ride?



- Age?
- Hills?
- Lazy?
- Fear!



Infrastructure Design Target '70s





What is **not** an All Ages & Abilities Bike Route?




Burrard Street Bike Lane



Infrastructure Design Target 2000



AAA - Adanac Bike Route





Design Target Today







AAA - Bike Paths




AAA – On Road





AAA – Separated Cycle Track





AAA – Pedestrians + Cyclists





AAA - Cars on the Outside + Buffer



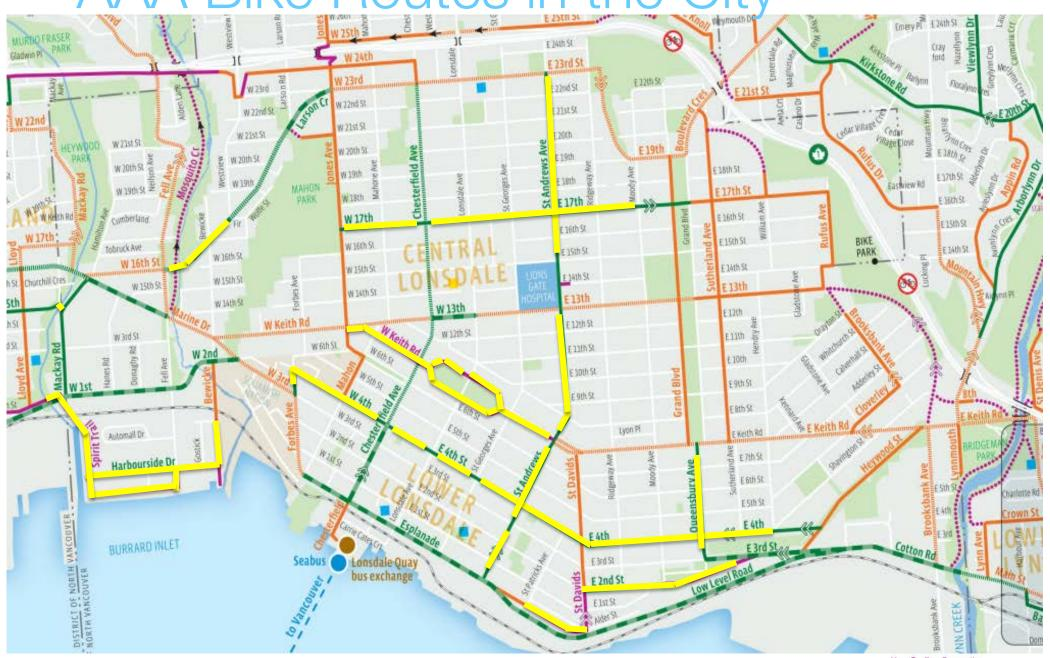


Restricting Car Access





AAA Bike Routes in the City









MAJOR BIKE ARTERIALS IN CNV









City	Project	Total Cost	Cost/km
Vancouver	Hornby Separated Bike Lanes	\$3.2 Million	\$1.9 Million
Vancouver	Dunsmuir Separated bike Lanes	\$0.8 Million	\$0.8 Million
Edmonton	North LRT Extension	\$755 Million	\$230 Million
Whistler	Sea to Sky Highway Improvements	\$600 Million	\$6 Million
Surrey/Delta	South Fraser Perimeter Road (New Highway)	\$658 Million	\$17 Million
Toronto	Jarvis Painted Bike Lanes	\$0.01 Million	\$0.003 Million
Calgary estimate, average costs	Multi-Use Pathways		~\$0.015 Million
	Painted Bike Lanes		~\$0.0025 Million



Penny Wise and Pound ---

- Painted Lane
- \$100,000 / km
- No increase in ridership

- Cycle Track
- \$600,000 / km
- 30 % increase in ridership





Home

News

Opinion

Business

Sports

Arts

Life

Health

Tech

Travel

Swerve

Separated bike lanes about four-times the cost of ordinary lanes

Council gives initial approval to downtown plan

BY JASON MARKUSOFF, CALGARY HERALD OCTOBER 11, 2012

















STORY

PHOTOS (1)



A cyclist makes his way along 10th Avenue S.W. during the afternoon rush hour. The City of Calgary is looking at creating segregated bike lanes downtown.

STORY TOOLS

E-mail this Article

Print this Article

Font: A A A A

SPOTLIGHTS

- Sign up for breaking news alerts
- Visit our Content Marketplace for Herald stories and pictures
- Join the conversation on the Herald's Facebook page
- Download the Herald's iPhone app



Economic Benefits

- Fewer cars = less tax \$ for road maintenance
- Car = \$.44/km Bike = $$.07/km^{1}$
- Improves parking for local shops \$\$
- Health care savings = 3.8 X initial costs²



Why City of North Vancouver? Inner City, Density





Why City of North Vancouver? Mixed Age, Family-Oriented



Why City of North Vancouver? Municipal Transportation Strategy

- 1) Pedestrian
- 2) Transit
- 3) Cycling
- 4) Delivery
- 5) Vehicles





How to Get to AAA in CNV?

- Allocate streets to the form of transportation you want
- Eliminate gaps in existing AAA routes
- Take advantage of development
- Arterial bike routes require separation
- Traffic diverters and traffic calming
- Consider one-way streets
- Pay now to pay less later



What the 60% Want







Cycle Track on Lonsdale!



