Vancouver-UBC Local Committee

July 21st, 2020

Web Meeting via Zoom



For a better web meeting:

- We may have many people online, so please mute your phone or microphone when you are not speaking
- Ensure your name is displayed so that we know who you are
- We have a volunteer co host who will watch the text chat queue and help make sure people can ask questions
- Take advantage of the text chat function; ask questions, raise your hand to speak, or provide feedback on a topic. This gives us a text log for the preparation of our minutes. Test it out before 6:30 pm by letting us know you are online
- If you are not logged in to the Zoom meeting you won't see the
 presentation, but you can access it on our wiki, here and follow along.
- You can either use computer audio (microphone and speaker), or dial in
- The dial in number is +1 778 907 2071
- The Meeting ID is 858 5921 5290; the one-time password is 052053

Meeting Agenda – page 1

- Web Meeting Best Practices
- Welcome, introductions, and announcements
- Updates from Working Group leads
- Deep Dive: Translink Regional Cycling Map
 - History
 - The State of Cycling report
 - Recommendations for Additional Routes

Meeting Agenda – page 2

- Consultations update
 - More Slow Streets implemented
 - Reducing Conflicts in Stanley park
 - Granville Connector
 - 10th Ave Improvements Phase 2
 - CoV Transportation Update to Council
 - Active and Sustainable Modes reached 54% of all trips
 - Neighbourhood lower speed limits, school zones
 - Council motion on enhanced mobility (e scooters)

Welcome and Introductions

- Welcome to new attendees
- Anything to add to the agenda?
- Minutes from June
- Announcements:
 - Learn2Ride Online course for youth ages 9-12. Please help spread the word
 - Bike to Shop returns in August
 - No Local Committee meeting in August
 - HUB Cycling AGM September 17th (via Zoom)
 - Any other announcements?

Updates from Working Group Leads

- Assessment Rides Jeff and Anthony
- Cycling in Parks Anthony for Lisa (see also Stanley Park topic)
- Arbutus Greenway Stan
- Cargo Bikes and Freight Sam
- East Van Greenway Clark
- Broadway Subway Jeff

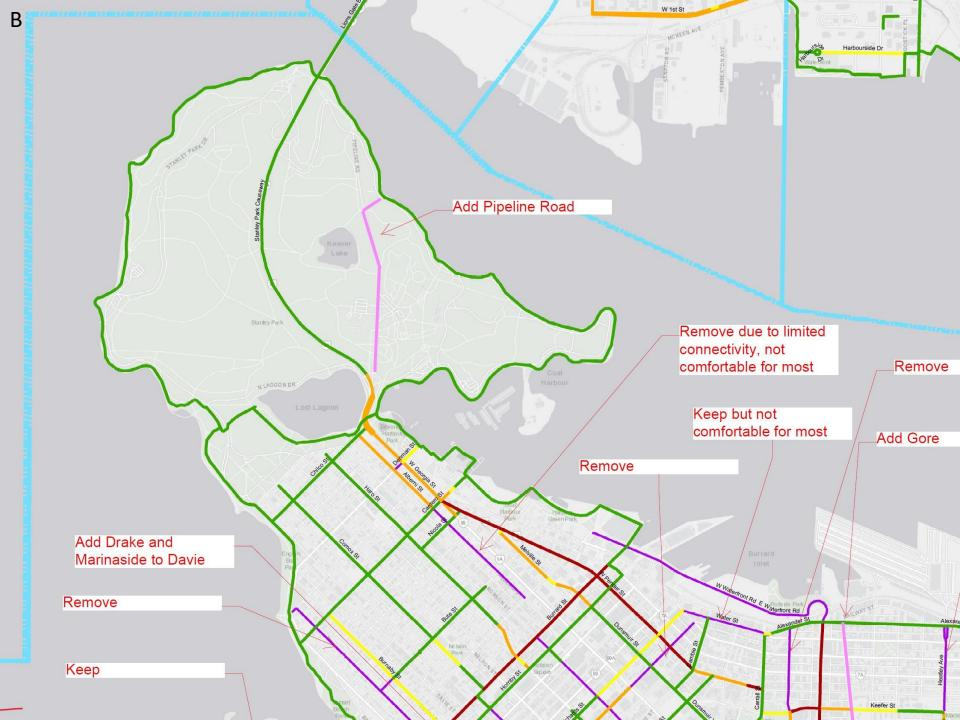
Deep Dive: Translink Regional Cycling Map

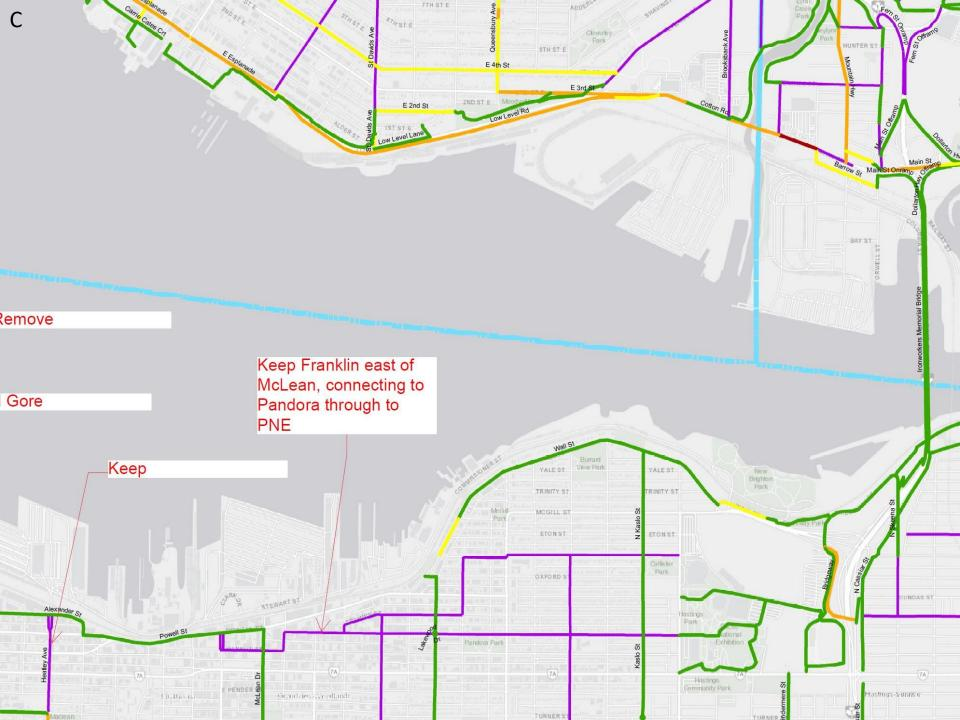
- HUB and Translink published the State of Cycling in Metro Vancouver report in February 2020
- This report produced an inventory of all cycling route infrastructure, evaluated for comfort and safety
- Translink has now contracted HUB Cycling to assist with the production of a new Regional Cycling Map, which will show routes based on their level of comfort
- Past Translink maps have included "Translink Recommended Routes" which are informal routes that are not part of the designated cycling network.
- These fill gaps in the network, are direct, are generally on local streets, and need to be considered comfortable by most users
- Each Local Committee has been asked to help validate the selection of these routes and to suggest additions

Regional Bikeway Map

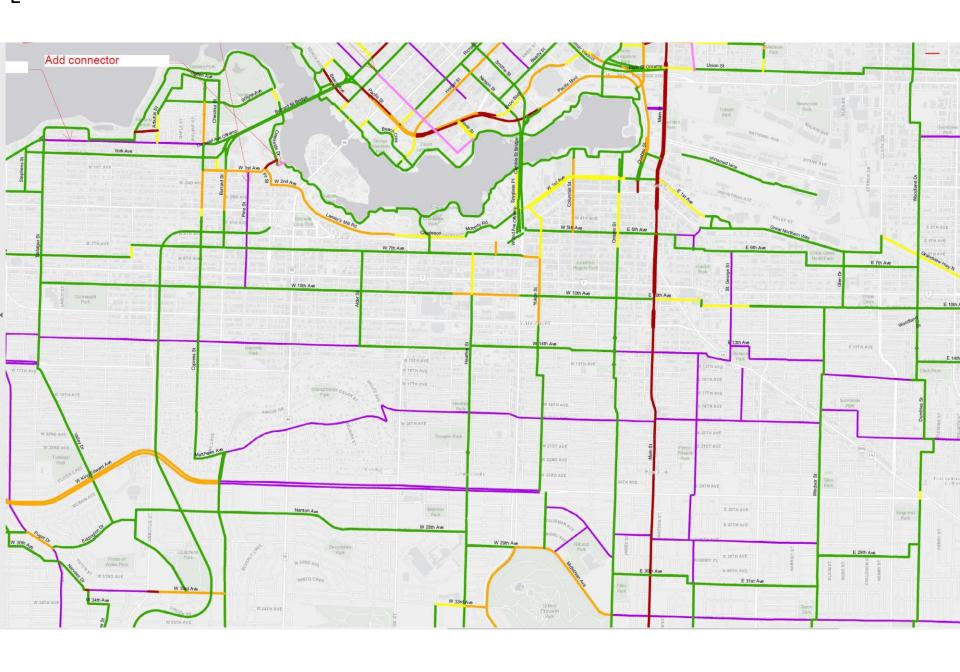
Deep Dive: Translink Regional Cycling Map

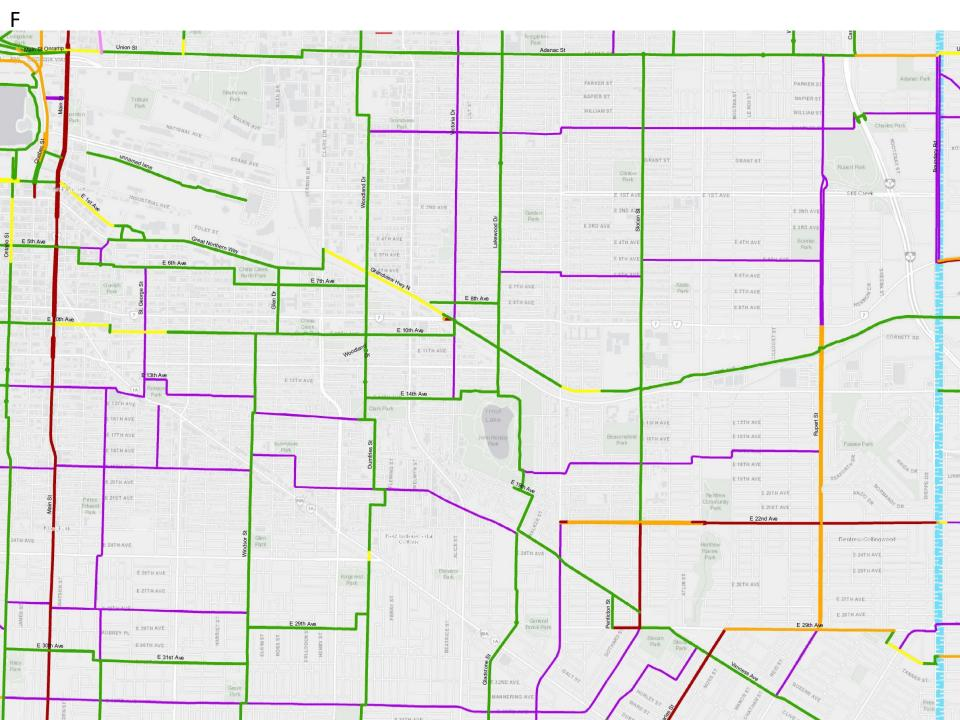
- The following maps show assessed routes from the SoC (green is most comfortable, red is least comfortable), and also the Translink suggested routes (in purple). Some of these are legacy routes dating back to 2010 and may not be relevant due to new routes being constructed nearby.
- At the meeting, and for the coming week, we will be accepting suggestions on whether the TL suggested routes should stay or be removed.
- We are also accepting suggestions on additional suggested routes that should be considered (in pink)

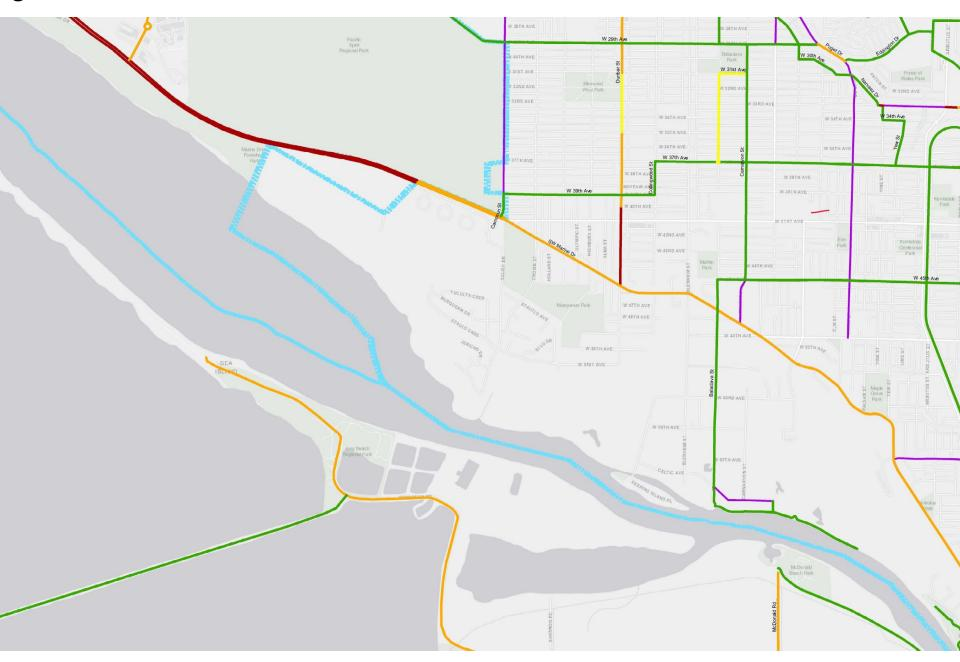


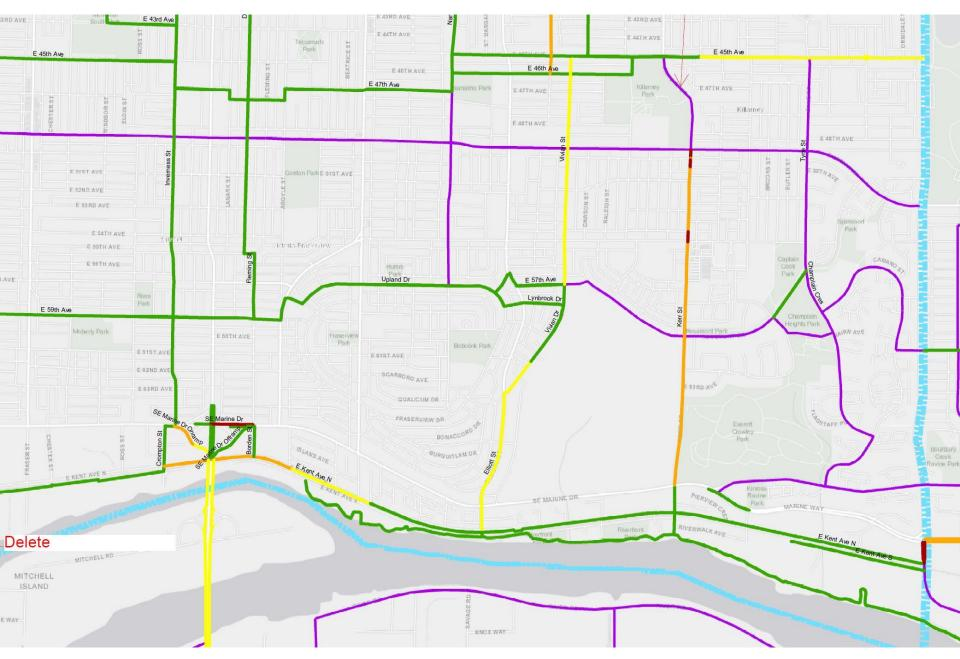








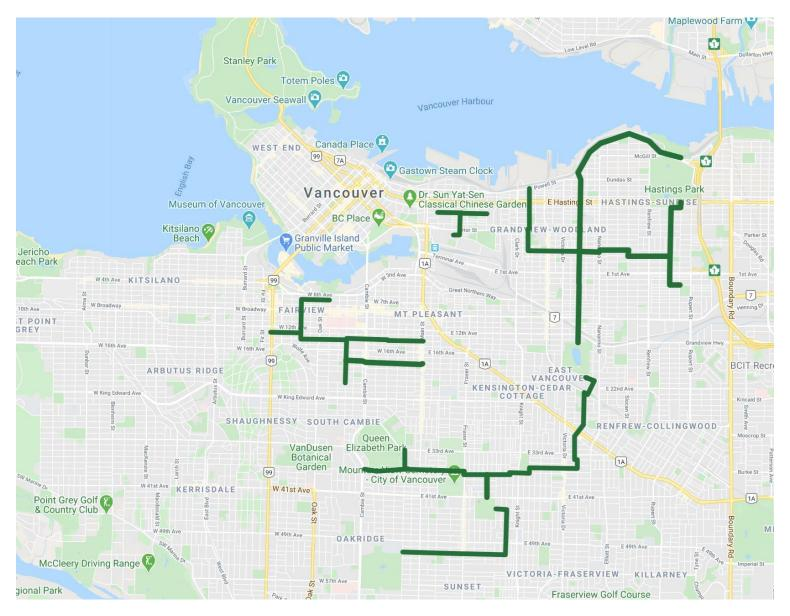




Ongoing Consultations

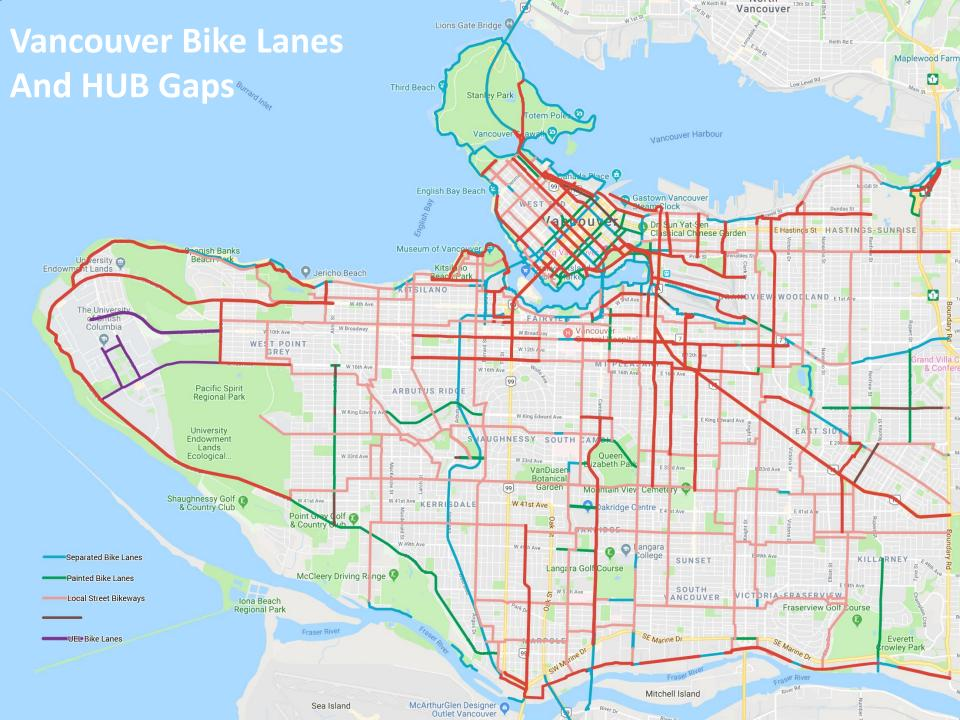
- More Slow Streets
- Reducing Conflicts in Stanley Park
- Granville Connector
- 10th Ave Improvements
- Transportation Update to Council
- City Council Motion on e scooter pilot program

Vancouver Slow Streets – July 16th

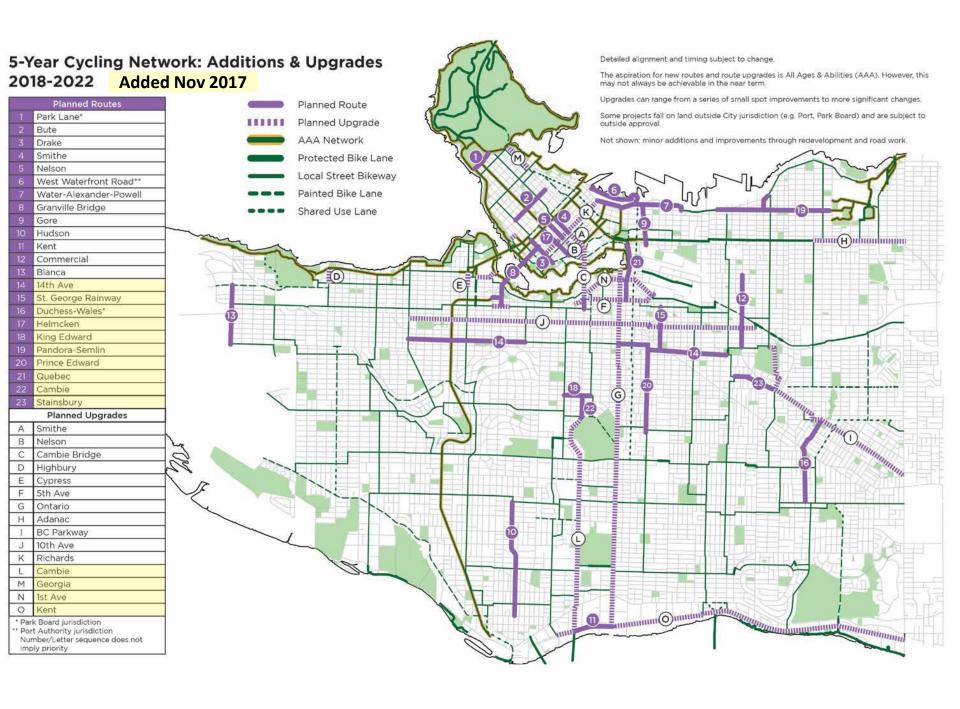


Appendices





Regional Bikeway Map



Translink Major Bikeway Network (MBN)

