#### Vancouver-UBC Local Committee

May 19<sup>th</sup>, 2020

Web Meeting via Zoom



#### Meeting Agenda

- Web Meeting Best Practices
- Welcome, introductions, and announcements
- Updates from Working Group leads
- Road Space Reallocation during (and after) the pandemic
  - Stanley Park, Beach Ave, queueing zones
  - City staff presentation to Council
  - Discussion on other opportunities in the City of Vancouver

#### For a better web meeting:

- We may have many people online, so please mute your phone or microphone when you are not speaking
- Ensure your name is displayed so that we know who you are
- We have a volunteer moderator (Anthony) who will watch the text chat queue and help make sure people can ask questions
- Take advantage of the text chat function; ask questions, raise your hand to speak, or provide feedback on a topic. Test it out before 6:30 pm by letting us know you are online (this also helps us with the meeting minutes)
- If you are not logged in to the Zoom meeting you won't see the presentation, but you can access it on our wiki, <a href="here">here</a> and follow along.
- You can either use computer audio (microphone and speaker), or dial in
- The dial in number is +1 778 907 2071
- The Meeting ID is 840 3163 4941; the one-time password is 276469

#### Welcome and Introductions:

- Welcome to new attendees
- Anything to add to the agenda?
- Minutes and action items from April
- Announcements:
  - HUB Cycling Go by Bike Week (in lieu of Bike to Work Week)
     will be May 25<sup>th</sup> 31<sup>st</sup>. Log your trips, attend a web seminar
  - Any other announcements?

# Updates from Working Group Leads

- Assessment Rides Jeff and Anthony
- Cycling in Parks Lisa
- Arbutus Greenway Stan
- Cargo Bikes and Freight Sam
- East Van Greenway Clark
- Broadway Subway Jeff

# Road Space Reallocation during the Covid 19 Pandemic

- Our Local Committee work on this file so far:
  - Our first discussion with the City on road space reallocation was on March 20<sup>th</sup>
  - We wrote to the City on March 31<sup>st</sup> and requested that road space be temporarily reallocated. Note: these are not road closures, they are reallocations of road space
  - Multiple discussions with City staff (ongoing)
  - Lots of correspondence from the public and HUB Cycling members
  - Media Radio, TV, and print interviews
  - Other groups Vancouver Public Space Network
  - On April 8<sup>th</sup>, HUB Cycling issued a call to all Metro Van municipalities to temporarily reallocate road space
  - HUB Cycling petition now over 2600 signatures

# The guiding principles we proposed for temporary road space reallocation:

- That this be done quickly. Response time matters
- That the reallocated lanes be temporary, using plastic pylons and signs
- That known congestion spots, listed on our HUB Cycling gap priority list, be considered first
- That priority be given to temporary cycling lanes that will also benefit people walking and queueing.

#### The locations we proposed:

- 1. Beach from Thurlow to Stanley Park to relieve pressure on the seawall paths and to provide access to Stanley Park ✓
- 2. Nelson and Smithe from Richards to Thurlow to connect the West End to False Creek
- 3. Cambie Bridge northbound to ease congestion on the MUP on the east side of the bridge
- 4. Quebec near Terminal, in both directions, to ease congestion on the paths in front of Science World
- 5. Pine from 1st to 7th to connect the Arbutus Greenway to 1st Ave
- 6. 1st from Creekside to Cypress, to connect the Arbutus Greenway and link the Seaside Greenway via the 1<sup>st</sup> Ave bypass, avoiding the tight spot at the north end of Creekside under the Burrard Bridge
- 7. Main St, to replace the unsafe shared lanes (sharrows) from 14th north
- 8. Pender or preferably Hastings from Burrard to Cardero, to ease congestion on the Seawall path
- 9. Georgia from Cardero to the Causeway, to ease congestion on the Seawall path (Georgia Gateway project)
- 10. Adanac overpass at Cassiar, a known trouble spot since the removal of calming related to the Fortis gas pipeline construction
- 11. Pacific at the Granville loops, a dangerous intersection
- 12. The Granville bridge, to ease congestion on the narrow sidewalks
- 13. Parallel routes to the Arbutus Greenway, to ease congestion along the AG
- 14. Ontario, from 16<sup>th</sup> to 1<sup>st</sup>, already through public consultation, and so ready to go as an interim measure
- 15. Expo Blvd in front of Costco (a Room to Queue candidate) where the painted bike lane is often blocked with vehicles, pushing bikes on to the sidewalk.

#### Park Board Reponses:

- Stanley Park roads were temporarily closed to most vehicles
- Stanley Park Seawall was closed to people on bicycles
- One commissioner commented in an interview that cars can't be kept out of Stanley Park
- Park Board Staff May 19<sup>th</sup> Communication to HUB:
  - Active monitoring continues
  - 25% increase in people using the park, so unable to return bikes to the seawall for now
  - Additional signage is being added regularly
  - 2 way cycling on the roads would require significant additional work

#### City of Vancouver Responses:

- Beach Ave eastbound lane reallocated to a temporary bidirectional bike lane (Park Lane to Hornby)
- 10 curb lane segments converted to loading/walking zones throughout the City
- Staff report presented to Council (select slides follow)

Changes to mobility patterns

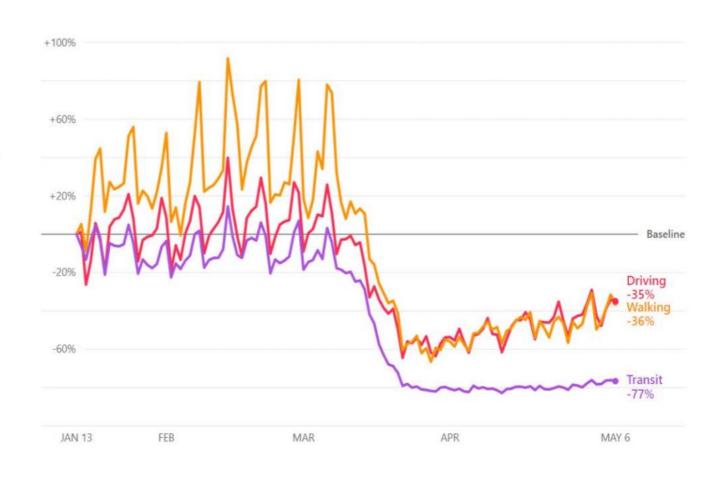
Source: City of Vancouver (Late April 2020 compared to late April 2019)



# Changes to mobility patterns

Within Vancouver

Source: Apple Mobility



#### Acute responses



Room to Queue



Room to Load



Room to Move

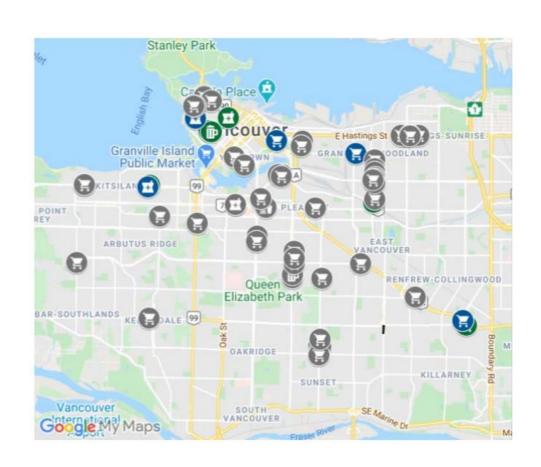
#### Room to Queue

10 installed

50+ locations on the list

Up to 30 planned

**\$5K per location** to install and \$3-5 K/month to maintain



#### Room to Load

- Short-term loading near businesses with high turnover to minimize physical contact
- 14 installed
- 2 on the way
- Implementing on a request basis and with Room to Queue zones



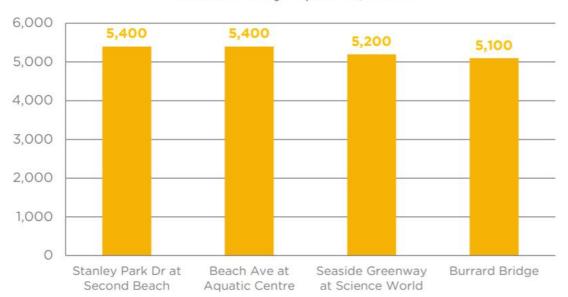
#### **Busy** Streets

- Prioritize critical connections and crowding
- Physically separate spaces for comfort, adding complexity to design
- Reallocate parking or travel lanes on arterial and commercial streets
- Prefer locations where:
  - ✓ Parking is already restricted (or can be)
  - Arterials with more than one travel lane per direction
  - Buses can remain on route, ideally making existing stops at the sidewalk
  - Centreline or individual travel lanes can be retained



#### Initial Data

Bike Volumes Wednesday April 15, 2020








# Room to Move Upcoming Focus Areas

#### 1. Employment areas for return to work

- Expand sidewalks in busy areas
- Cycling connections between employment zones



# Room to Move Upcoming Focus Areas

- **2. Slow streets** (greenways and local streets)
- Reduce/slower traffic on busy greenways
- Local opportunities for exercise
- Expand neighbourhood open spaces using streets adjacent to parks



#### Slow Streets

- Stage One Potential 50 km across the city

  - May Jul Construction-style barriers
    - 'Local Traffic Only' signs

- **Stage Two** Monitor outcomes and feedback from public

  - Jul Sep Install tactical traffic calming at key locations
    - Enhance connections to public life recovery projects



#### Slow Streets

Stage Three • Sep - 2021

 Gather data and feedback on how walking, cycling and rolling has changed on these streets

How do experiences along Slow Streets inform Mobility Recovery Planning, Climate Emergency Response, and Vancouver Plan?

 Review opportunities to fast-track future greenway, public space and neighbourhood traffic calming projects



# Additional Details included in the CoV Staff Report to Council

- Examples from other cities
- Mobility Recovery (supporting transit ridership)
- Integration with the Vancouver Plan, Climate Emergency Response, and Employment Lands and Economy Review
- Potential increase in private vehicle use
- Short-term and long-term opportunities
- Public Life and Business Recovery, with a focus on High Streets

## Federal Announcement May 19th

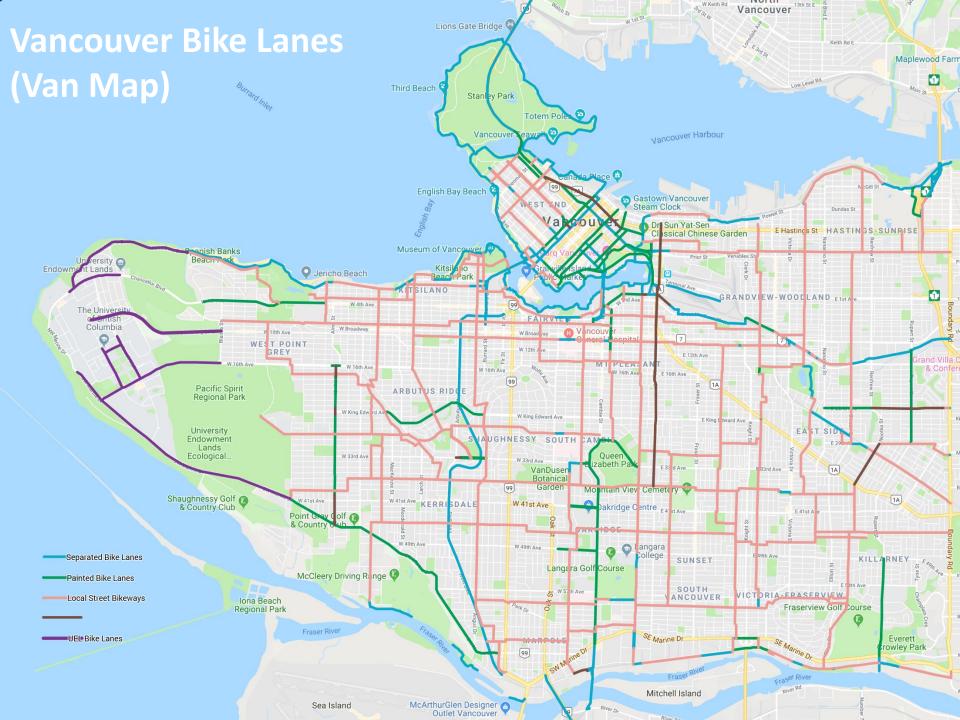
- Funding for infrastructure projects related to Covid 19 responses
- "Helping people get outside safely will be a priority, such as new or better paths, bike lanes, and nature trails"
- Up to \$3.3 billion available
- Funds must be spent by the end of 2021
- Up to 80% federal funding, rest to province and municipality

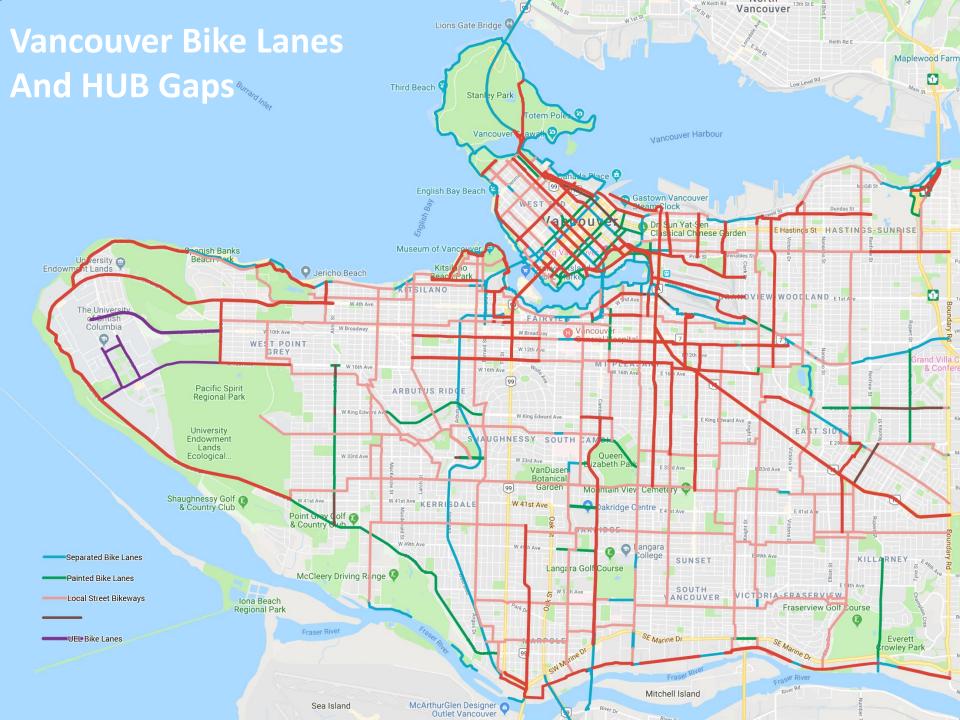
#### Discussion Questions

 What would you like to see the priorities be for Vancouver?

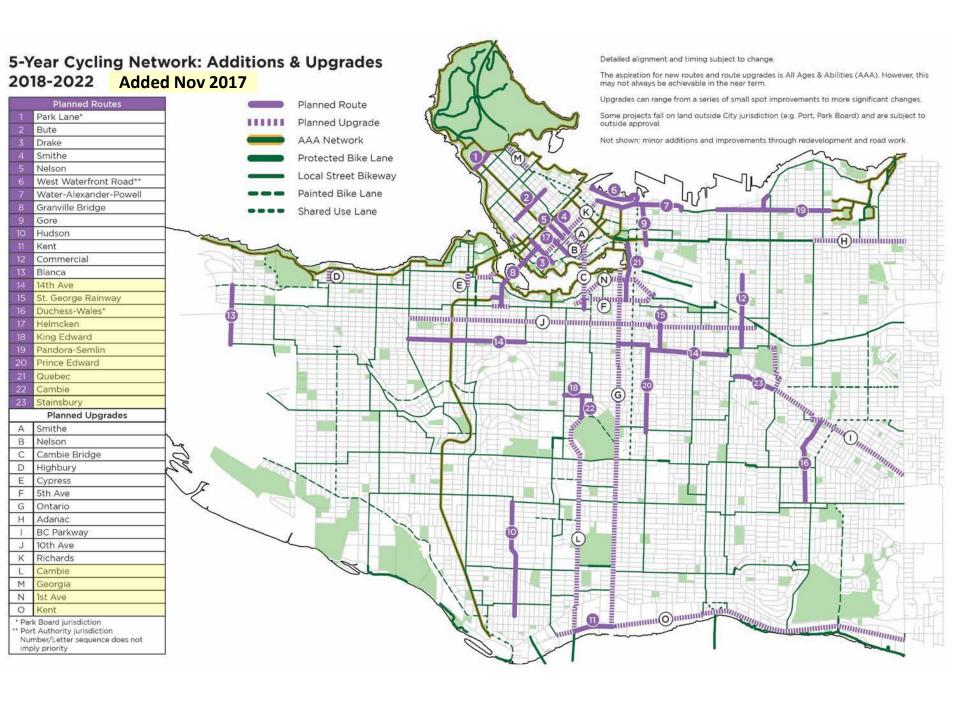
 How would you balance short term temporary installations vs long term installations?

# Appendices





# **Regional Bikeway Map**



#### Translink Major Bikeway Network (MBN)

