### Vancouver-UBC Local Committee

October 15<sup>th</sup>, 2019



Your Cycling Connection

www.bikehub.ca

# Topics

- Consultation Updates Various
- Deep Dive Topics
  - Van Play
  - Prior Street Collector and Grade Separation

### John Hendry Park (Trout Lake)



# 2015 Master Plan (not adopted)

### **Circulation Concept**

The circulation system expands the pedestrian trail network and addresses current issues between active transportation and recreational trail users.

Note: Feedback from the public indicated further discussion on the location, extents and enclosure of the dog off-leash area is needed. The outcomes of this process will likely trigger the need for updates to the circulation concept.

### E 14th ACTIVE TRANSPORTATION CONNECTION New link to existing route PARK ENTRY FEATURE

### Major entry point

· Seating, signage, feature art, park map

### 5 MULTI-USE TRAIL TO COMMUNITY CENTRE

Shared recreational uses (walking, cycling, etc.)
 Located to limit impacts on existing trees

### **18 PARK ENTRY FEATURE**

· Signage, feature art

### 12 COMMUNITY CENTRE PARKING

- As existing
- Future improvements to capture, clean and divert run-off to Trout Lake

### 17 END OF TRIP CYCLING FACILITIES

- Covered secure parking
- Bike pump station

### **14 LAKE LOOP TRAIL**

- · Universally accessible, paved route
- Complete loop around lake
- Approximately 1.25 km long
- Could have distance markers for exercise

### 15 SOUTHWEST LOOP TRAIL

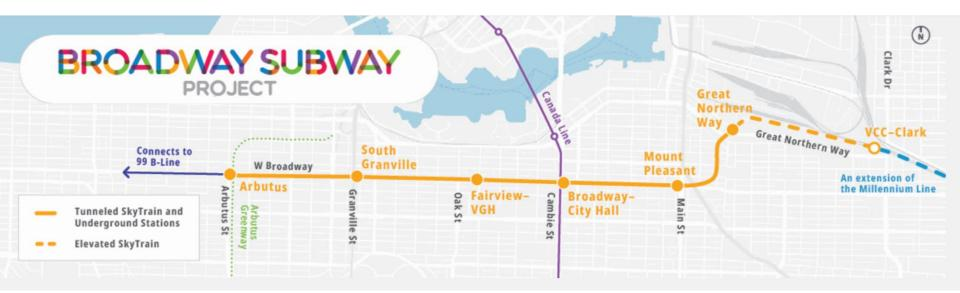
- Connected trail loop
- Approximately 1/2 km
- Could have distance markers for exercise



NORTH ACTIVE

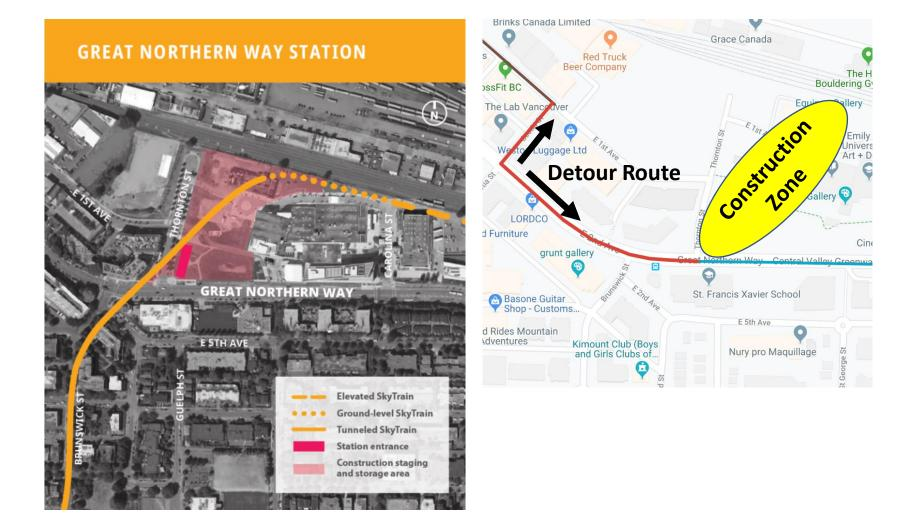
TRANSPORTATION CONNECTION

### Broadway Subway

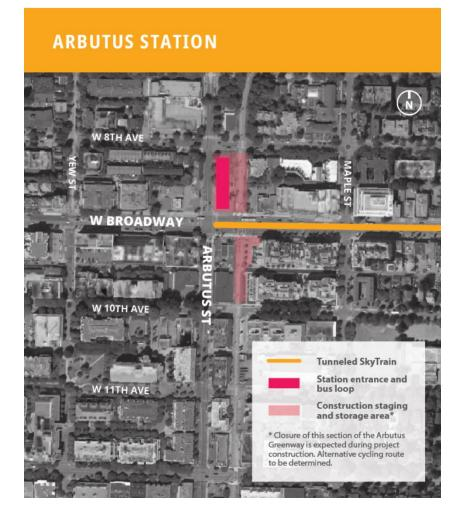


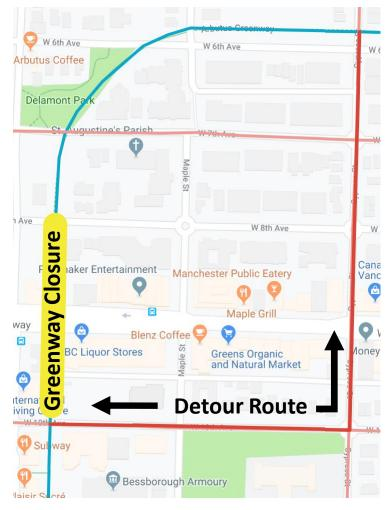
- Construction impacts:
  - Great Northern Way Station
  - Arbutus Station
  - Along 10<sup>th</sup> especially including around Granville
  - Along 7<sup>th</sup> especially from Granville to Fir

# Great Northern Way Station Construction Mitigation



# Arbutus Station Construction Mitigation

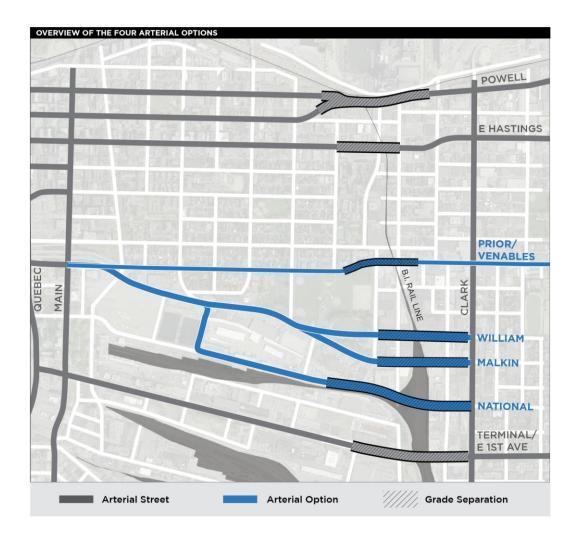




### Park Board Van Play

- Cycling in Parks
- To and Through
- Developing an asset inventory
- Setting asset targets

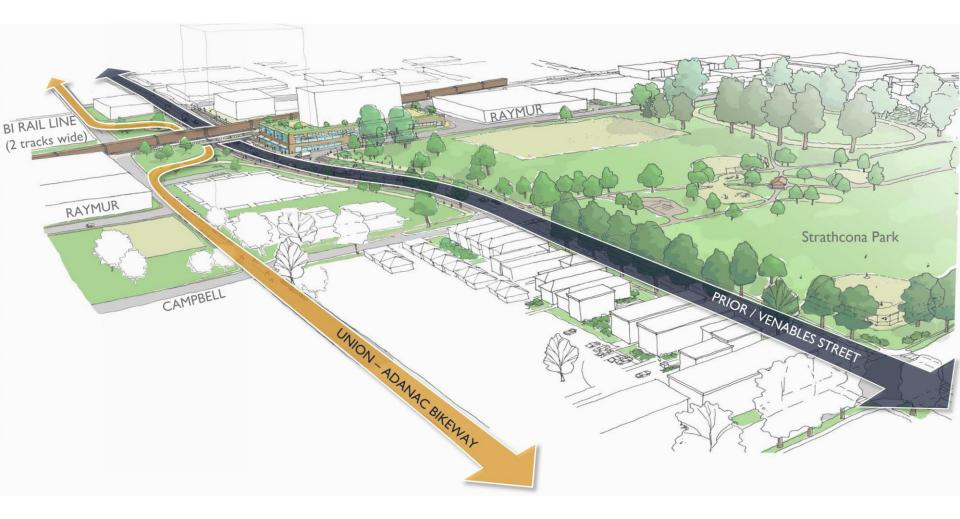
# Prior St Collector and Rail Crossing



- Four arterial options evaluated
- Community Panel recommendation for National/Charles
- Staff recommendation for Prior/Venables

   (now approved by
   council) due to cost
   issues

# Proposed Underpass (conceptual)

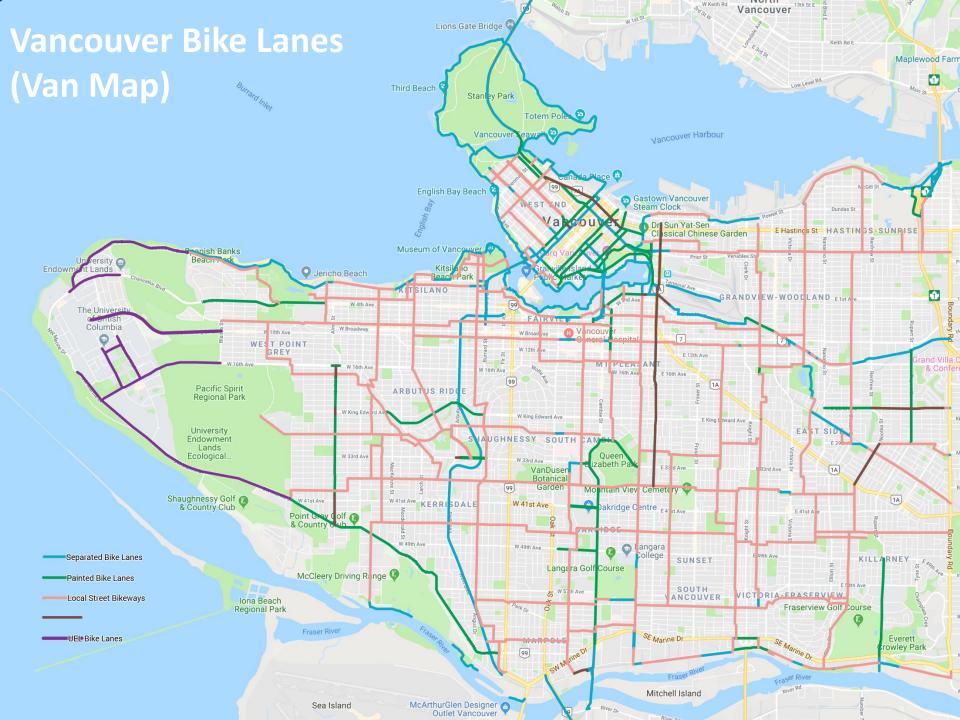


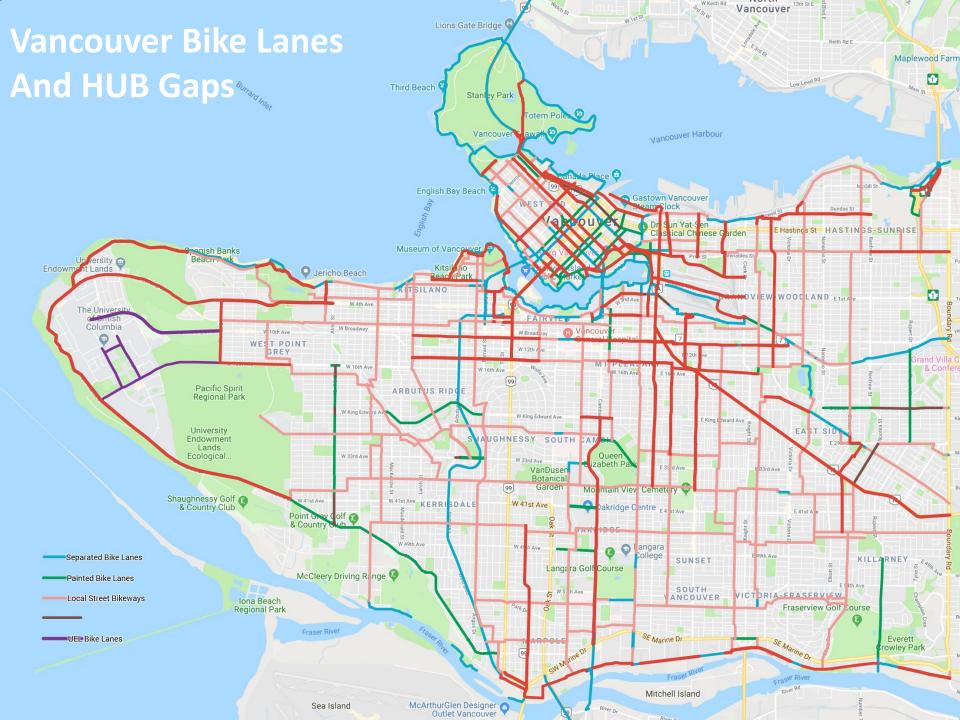
# Seawall Detour at Hornby

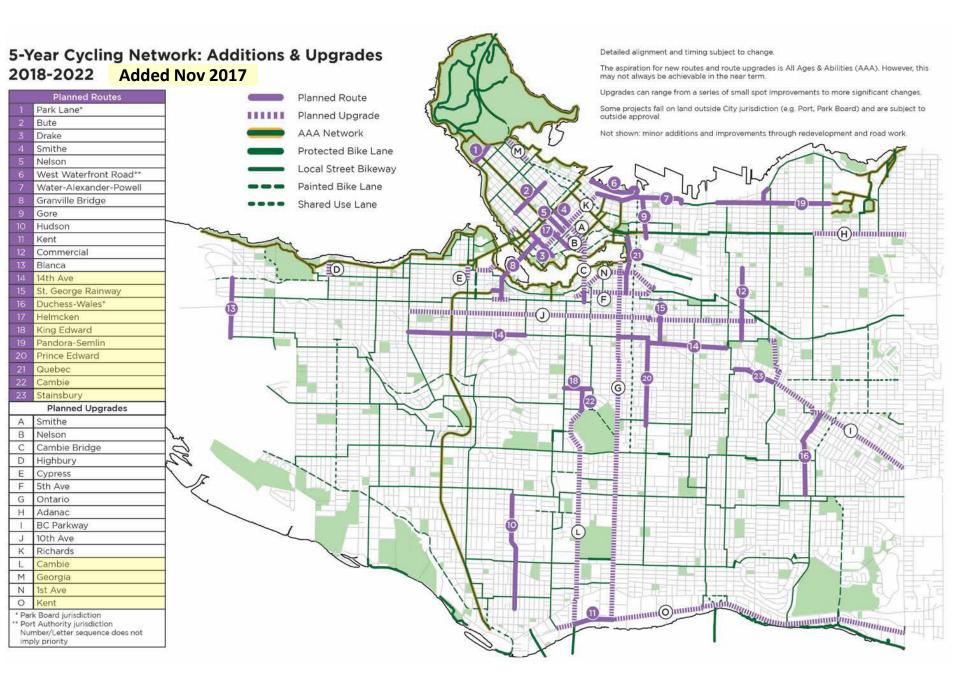


- Part of the Seaside
   Bikeway, but on private
   (strata) property with a
   public right of way
- Extended construction in the rotunda due to building damage from the tree; route is currently blocked to through passage
- Detour on the seawall for people walking and cycling
- City will follow up on improvements to the detour route

# Appendices



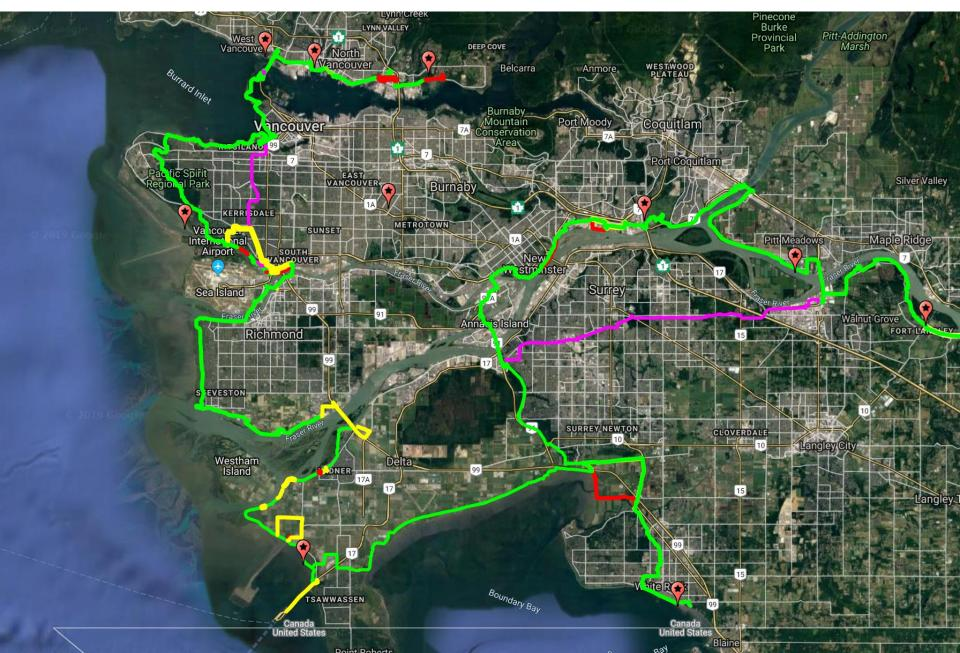




### Translink Major Bikeway Network (MBN)



### Great Blue Heron Way



	Type *	Class A** (Comfortable for most people)	Class B (Comfortable for some people)	Class C (Comfortable for few people)	Notes
	Separated from vehicle traffic				
1	people cycling, may be unidirectional or	Unidirectional 2.1-3.0 m Posted Speed: N/A	Width: Bidirectional 2.4-3.0 m, Unidirectional 1.5-2.0 m Posted Speed: N/A Volume: N/A	facilities would be unclassified but may be shown on a regional cycling map	When in a road right of way (ROW): A bike path should fall outside of the Clear Zone (>1.2 m on roadways with posted speeds of <60 km/h - see Transportation Association of Canada Geometric Design Guide (TAC GDG), Table 7.3.1 for higher speed roads). Further, designs of bike paths should avoid obstacles in the pathway, include adequate sight lines and lighting, be direct, and avoid the use of rigid bollards. If cyclist volumes exceed 1,500 per day then recommended facility widths shall be >3.6 m bidirectional, and >2.4 m unidirectional. Bike Path's are generally appropriate near higher speed roads.
2		Unidirectional 2.1-3.0 m Posted Speed: ≤60 km/h	Width: Bidirectional 2.4-3.0 m, Unidirectional 1.5-2.0 m Posted Speed: ≤80 km/h Volume: N/A	regional cycling map	Separation from vehicles by delineator (curbs, bollards, concrete barriers, etc.) is required. Type of delineator dependent on speed and volume of traffic (for specific details see TAC GDG Chapter 5, section 5.7.5). Parking may provide additional barrier beyond the delineator - at a minimum curbstops over 100 mm high are necessary with periodic gaps for drainage and wheelchair access. Width of delineator is 0.30-1.0 m. If adjacent to parking, min separation is >0.80 m (Class A), >0.60 m (Class B). Volume: If motor vehicle ADT is greater than 4,000, this facility is more acceptable than others. If cyclist volumes exceed 1,500 per day then recommended facility widths shall be >3.6 m bidirectional, and >2.4 m unidirectional.
3	for shared use by people cycling and pedestrians.	Unidirectional bikes 3.0-4.0 m Posted Speed: N/A Volume: N/A	Width: Bidirectional 3.0-3.9 m, Unidirectional bikes 2.4-2.9 m Posted Speed: N/A Volume: N/A Paved	Unidirectional bikes 2.1-2.3 m Posted Speed: N/A Volume: N/A Unpaved	MUP's are not intended to replace a sidewalk where there is sufficient motor vehicle or pedestrian and bicycle traffic that may lead to high rates of conflict. As a guide, MUPs are not appropriate when pedestrian and bicycle traffic volumes exceed a total peak hour volume of 200 users or where motor vehicle volumes on the parallel roadway exceed 4,000 ADT. MUPs are generally appropriate near higher speed roads. A MUP should fall outside of the Clear Zone (>1.2 m on roadways with posted speeds of <60 km/h - see TAC GDG, Table 7.3.1 for higher speed roads). Further, designs of MUPs should avoid obstacles in the clear zone, include adequate sight lines and lighting, be direct, and avoid the use of rigid bollards.
	Unseparated from vehicle traffic				
4	Neighbourhood Street Bikeway or Shared Roadway: Bikes and motor vehicles share the roadway, which provides a continuous corridor of suitable operating conditions for people cycling, including limiting exposure to motor vehicle traffic. Can include a variety of roadways including local roads, alleys and service roads.	parking both sides 8.0 - 11.0 m Posted Speed: ≤30km/h Volume: ≤1,000 ADT Traffic control at all major intersections designed to be bicycle	Width: Parking one side 5.5 - 7.5 m, parking both sides 8.0 - 11.0 m Posted Speed: s30km/h Volume: s2,000 ADT Traffic control at all major intersections designed to be bicycle activated. Traffic diversion and traffic calming preferred.	Posted Speed: ≤50 km/h Volume: ≤3,000 ADT	Traffic diversion can include such treatments as directional and median barriers. Traffic calming can include such treatments as raised crossings, and bicycle permeable humps and chicanes. All such facilities should include shared lane markings to indicate the potential presence and positioning of people cycling. Municipalities are encouraged to limit posted speeds to 30 km/h on all Neighbourhood Street Bikeways and Shared Roadways. Widths: If curb less than 100 mm, or parking along curb, gutter pan can be included in width. Otherwise, width excludes gutter pan.
5	Bike Lane: On-road facility adjacent to a curb or a parking lane and delineated from motor vehicles with paint markings.		Width: 1.8 - 2.4 m Posted Speed: ≤50 km/h Volume: ≤4,000 ADT Absence of curbside parking.	Width: 1.5-1.7 m Posted Speed: <60km/h Volume: N/A Presence of curbside parking permitted. If present, a buffer should be included btwn parking and bike Jane. Combined curbside parking & buffer should be >3.0 m.	If parking present or speeds/ volumes might exceed limits or over 1,500 people cycling per day, protected bikeway recommended. Widths: If curb less than 100 mm, or parking along curb, gutter pan can be included in width. Otherwise, width excludes gutter pan.
6	Bike Accessible Shoulder: Signed and marked, paved area with no curb, located to the right of roadway general purpose travel lanes, and separated from general purpose lanes by white edge line or painted buffer. Usually in rural areas. May be shared with pedestrians.		Width: 1.8-2.4 m Posted Speed: <50 km/h Volume: ≤4,000 ADT		Parking not permitted in bikeway. If speeds/ volumes exceed limits, or over 1,500 people cycling per day protected bikeway recommended Width for buffered facility: 2.4-3.5 m total, bike lane 1.8-2.4 m

\* In all cases pavement markings (bicycle stencils) and signage are necessary at regular intervals and should be placed 20 to 30 metres in advance of, and following each intersection and other decision points, or every 400 m when intersections are not present.

\*\* Those facilities that do not meet the criteria for Classes A, B and C will be considered unclassified bikeway facilities. Such facilities should be upgraded over time to meet criteria for designated bikeways.