





Yo

ΗU ΗL

Lo

Maps & Route Planning

Route planning has a HUGE impact on safety! Plan ahead.

- · Route planning best practices
- · Google Maps route planning Cycling in Vancouver
- Metro Vancouver Maps (TransLink)
- Bike to Transit · Cowlines - multimodal trip planning
- Metro Vancouver Municipality Maps
- Let's Go Biking (Easy rides around) Metro Van for all ages and abilities)



Insurance & Theft

Be prepared in case of an incident on your bike, or when encountering a dangerous situation on a bike route.

- · Insurance: Are you covered? Bike Theft
- Been in a Collision? BikeMaps.org lets you track collisions and near misses



or to events

Buying a Bike

Resources to help you decide which bike makes sense for you - cargo, road, hybrid, or city/commuter.

- · Bike Shops with HUB Member Discounts
- · Cargo Bike Buying Guide PST-Free Bikes, Trikes, and Related
- · Bikeshare: in Vancouver, we recommend Mobi Bikes
- Commuter Bike Shopper's Checklist
- · Bike fitting services and 'try before you buy' options



Cycling Safety & Tips

Our Streetwise program includes a variety of public courses to reach people with different skill and experience levels. Sign up today!

- Cycling Courses
- Cycling with Families: SpokesMama Blog, Portland Family Biking Guide
- Newcomers Guide to Cycling 10 Cycling Safety Tips
- BikeSense: A Guide on Cycling Laws and Safety in BC



Cycling Groups

Local cycling groups meet regularly to discuss cycling issues. You are welcome to join!

- HUB Local Committees
- Recreational Cycling Groups
- Become a HUB Member





Issues & Improvements

Help maintain cycling infrastructure by reporting potholes and unsafe street conditions or to request improvements. Or get involved in a HUB Local Committee and help us write letters, attend meetings and consultations.

- Learn more about the
- #UnGapTheMap campaign
- In Vancouver, call 311







TransLink 2019-2020 Capital Cost Sharing Infrastructure Programs

- Bicycle Infrastructure Capital Cost Share (BICCS) Program
- Major Road and Bike Network (MRNB) Program
- Walking Infrastructure to Transit (WITT) Program



Bike Awards Nominations

Infrastructure Improvement Award

Volunteer Appreciation Award

Deadline: Friday, Dec. 7th, 2018





west vancouver

CULTURE

PROPERTY

TRANSPORTATION

ECONOMY

GOVERNMENT

BE INVOLVED

HOME » PARKS & REC » WALKING & HIKING » SPIRIT TRAIL

WALKING & HIKING

baden powell trail

brother's creek forestry heritage walk

brother's creek trail

capilano pacific trail centennial seawalk

hollyburn cabin area

lawson creek heritage walk

lighthouse park trails

millstream trail

old brewis trail

seaview walk

▼ spirit trail

background: spirit trail

trans canada trail

whyte lake trail

SPIRIT TRAIL



Once complete, the Spirit Trail will connect the communities of Horseshoe Bay and Deep Cove with a continuous, relatively flat pathway for walkers and joggers, cyclists and in-line skaters, and people with mobility aids. The West Vancouver portion will provide a connection between the Lions Gate Bridge and Horseshoe Bay.

Trail Etiquette

- · Helmets are required for bikers, in-line skaters and skateboarders
- . Keep to the right of the trail and only pass on the left
- · Use the trail with caution and watch for cyclists, walkers, joggers, skateboarders, in-line skaters and people with mobility aids

Here's some background information on the Spirit Trail. You can also find more information on the City and District of North Vancouver websites.

Infrastructure Improvement Award

The HUB Bike Awards recognized West Vancouver for the great work and vision on the Ambleside Spirit Trail bike route. Learn more.



#UNGAPTHEMAP

The bike route just dumped you.

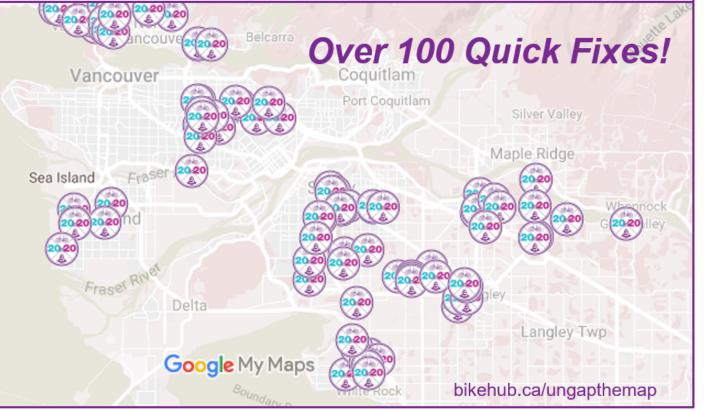
Adopt a Gap







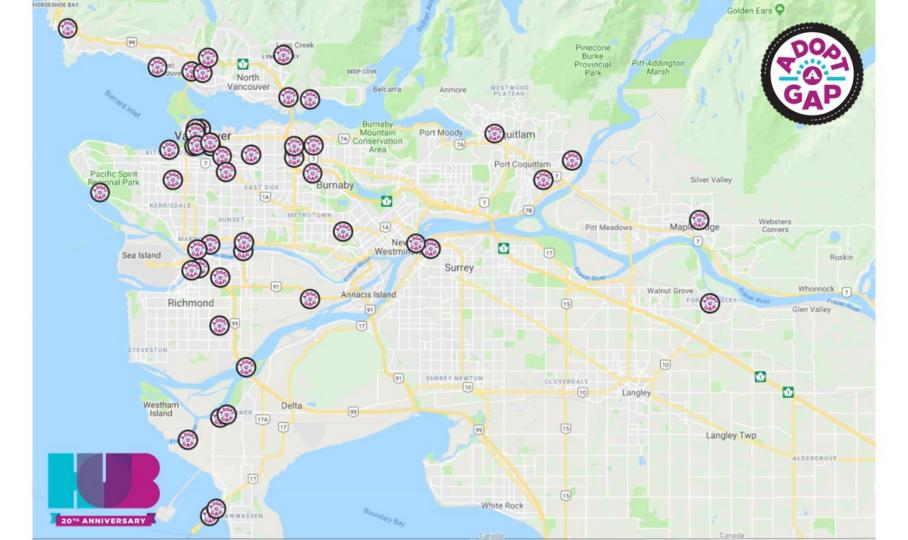


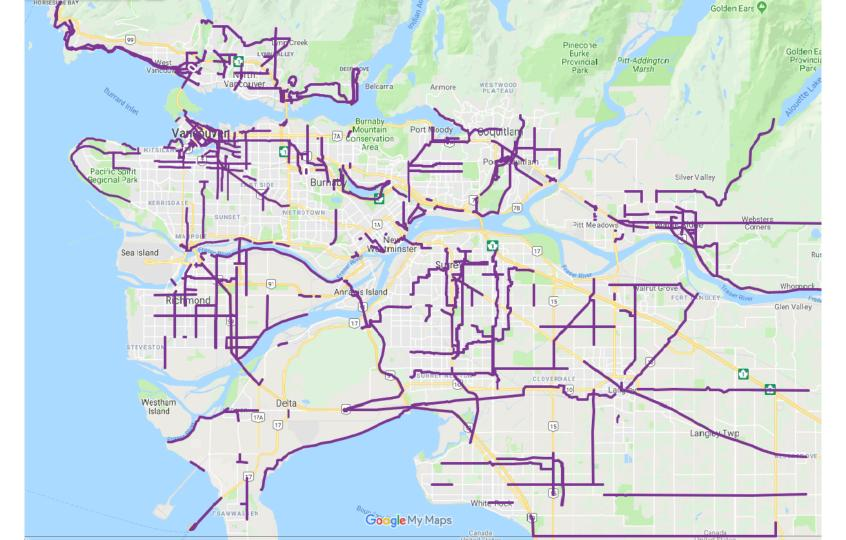


Gap Priority List Update

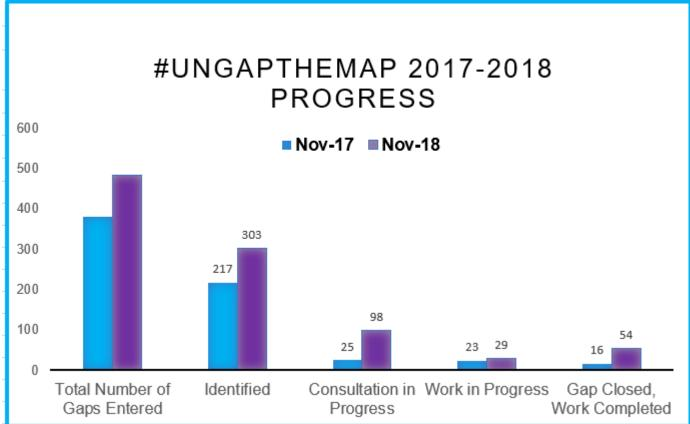
						WHO				
NEW REF#	NAME OF PRIORITY	SCOPE / BOUNDARIES	STATUS	LOCAL COMMITTEE PRIORITIES	RELATED / DEPENDENT	SUBMITTED BY	LEAD COMMITTEE	SECONDARY COMMITTEE	PRINCIPAL MUNICIPALITY	PRINCIPAL JURISDICTION
Do not change REF # or add/ delete cells	Short description	Max 50 characters	Select one	Use to flag top issues for each Local Committee or RAC	Ref # of related issues	Committee member or staff	Local Committee or RAC	Local Committee or RAC, if applicable	Select one	Select one
Filters =	₹	-	÷	÷	÷	÷	÷	÷	÷	÷
605	No 3 Road Southbound - Sea Island Way to Granville	Sea Island Way to Granville	Consultation In Progress	Top ▼		Arno	Richmond ~	<u> </u>	Richmond *	Municipal *













#UnGapTheMap

















ELECTIONS ARE OVER.

NOW WHAT?