Vancouver-UBC Local Committee

April 21st, 2020

Web Meeting via Join Me



Topics

- Web Meeting Practices
- Road Space Reallocation During the Pandemic
 - Background
 - Stanley Park
 - Beach Ave
- Consultations and Improvements
 - West 3rd Ave at MacDonald
 - Plaza of Nations repainting

For a better web meeting:

- We don't know how many will attend, so we will learn as we go
- Please mute your phone or microphone when you are not speaking,
 to reduce background noise for other participants
- Please enter your name in the circle so that we know who you are
- We have a volunteer moderator (Anthony) who will watch the chat queue and help make sure people can ask questions
- If you are not logged in to the <u>Join Me meeting</u> you won't see the presentation, but you can access it on our wiki, <u>here</u> and follow along.
- The dial in number is +1.778.654.8779
- The Conference ID is 859-185-641 #

Road Space Reallocation during the Covid 19 Pandemic

- There are lots of examples from around the world, helping to ensure that there is space for physical distancing
- Our first discussion with the City on road space reallocation was on March 20th
- We wrote to the City on March 31st and requested that road space be temporarily reallocated. Note: these are not road closures, they are reallocations of road space
- We have also discussed this with City staff, multiple HUB Cycling members who have written letters, and with the Vancouver Public Space Coalition
- On April 8th, HUB Cycling issued a call to all Metro Van municipalities to reallocate road space. It is <u>here</u>

Road Space Reallocation during the Covid 19 Pandemic

- HUB is running a petition to request more road reallocations across Metro Vancouver. Sign <u>here</u>
- HUB is promoting bike shops and delivery services that are open. See the directory <u>here</u>
- The City of Vancouver has a <u>Covid dashboard</u>. It shows that while vehicle volume and the number of people walking are both down, cycling is up 36% over a comparable day last year, as measured at key intersection.
- Here is a <u>blog post</u> with a GIS model calculating which streets could be closed to create more open space

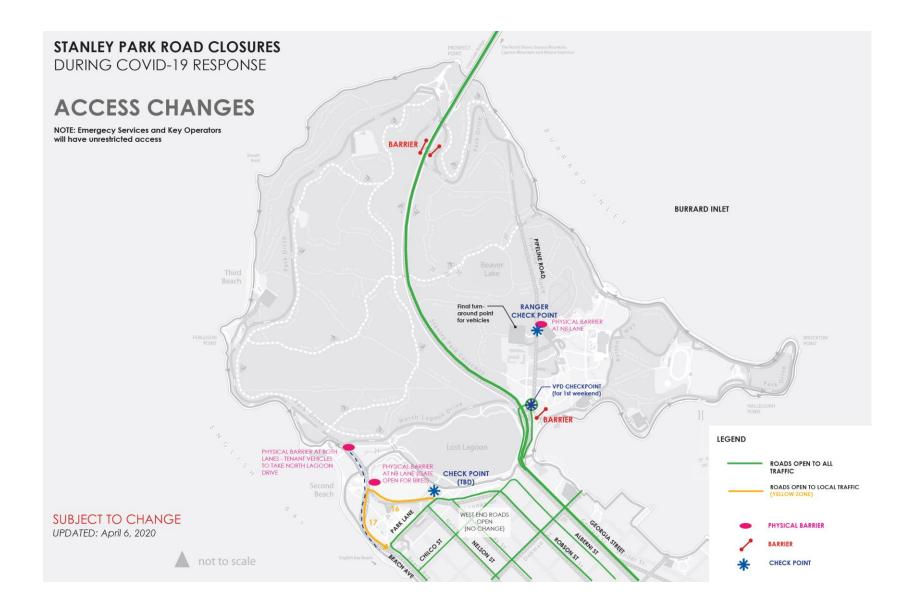
The guiding principles we proposed for road space reallocation:

- That this be done quickly. Response time matters
- That the reallocated lanes be temporary, using plastic pylons and signs
- That known congestion spots, listed on our HUB Cycling gap priority list, be considered first
- That priority be given to temporary cycling lanes that will also benefit people walking.

The locations we proposed:

- 1. Beach from Thurlow to Stanley Park to relieve pressure on the seawall paths and to provide access to Stanley Park ✓
- 2. Nelson and Smithe from Richards to Thurlow to connect the West End to False Creek
- 3. Cambie Bridge northbound to ease congestion on the MUP on the east side of the bridge
- 4. Quebec near Terminal, in both directions, to ease congestion on the paths in front of Science World
- 5. Pine from 1st to 7th to connect the Arbutus Greenway to 1st Ave
- 6. 1st from Creekside to Cypress, to connect the Arbutus Greenway and link the Seaside Greenway via the 1st Ave bypass, avoiding the tight spot at the north end of Creekside under the Burrard Bridge
- 7. Main St, to replace the unsafe shared lanes (sharrows) from 14th north
- 8. Pender or preferably Hastings from Burrard to Cardero, to ease congestion on the Seawall path
- 9. Georgia from Cardero to the Causeway, to ease congestion on the Seawall path (Georgia Gateway project)
- 10. Adanac overpass at Cassiar, a known trouble spot since the removal of calming related to the Fortis gas pipeline construction
- 11. Pacific at the Granville loops, a dangerous intersection
- 12. The Granville bridge, to ease congestion on the narrow sidewalks
- 13. Parallel routes to the Arbutus Greenway, to ease congestion along the AG
- 14. Ontario, from 16th to 1st, already through public consultation, and so ready to go as an interim measure
- 15. Expo Blvd in front of Costco (a Room to Queue candidate) where the painted bike lane is often blocked with vehicles, pushing bikes on to the sidewalk.

Stanley Park – Road Reallocation



Beach Ave (Hornby to Park Lane)









Kits Beach Park





Other Opportunities

•

Recent City work – 3rd & Macdonald

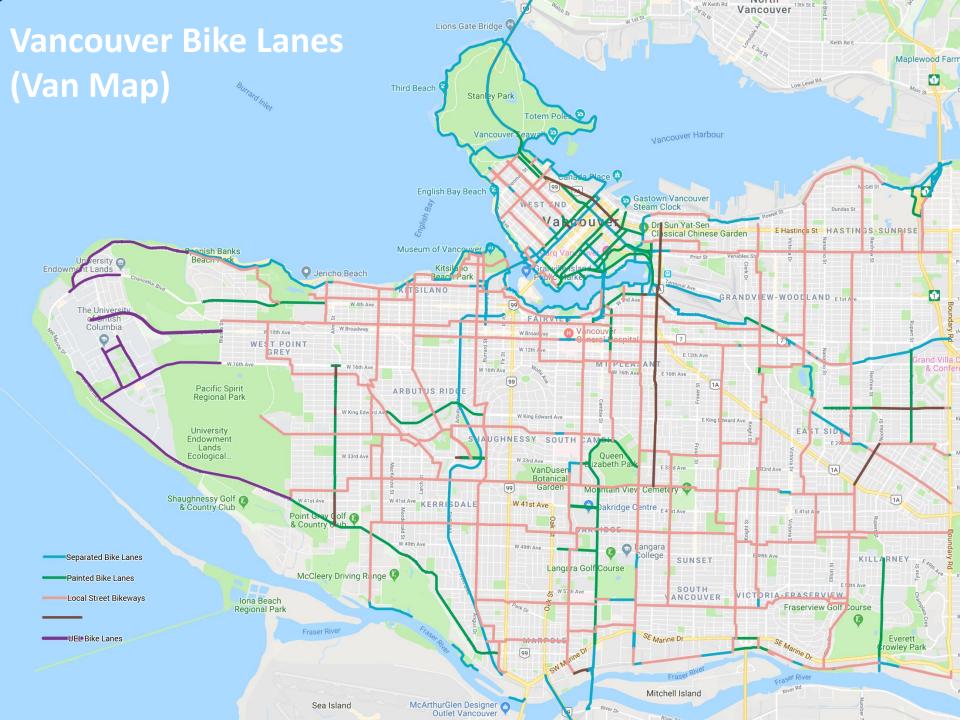


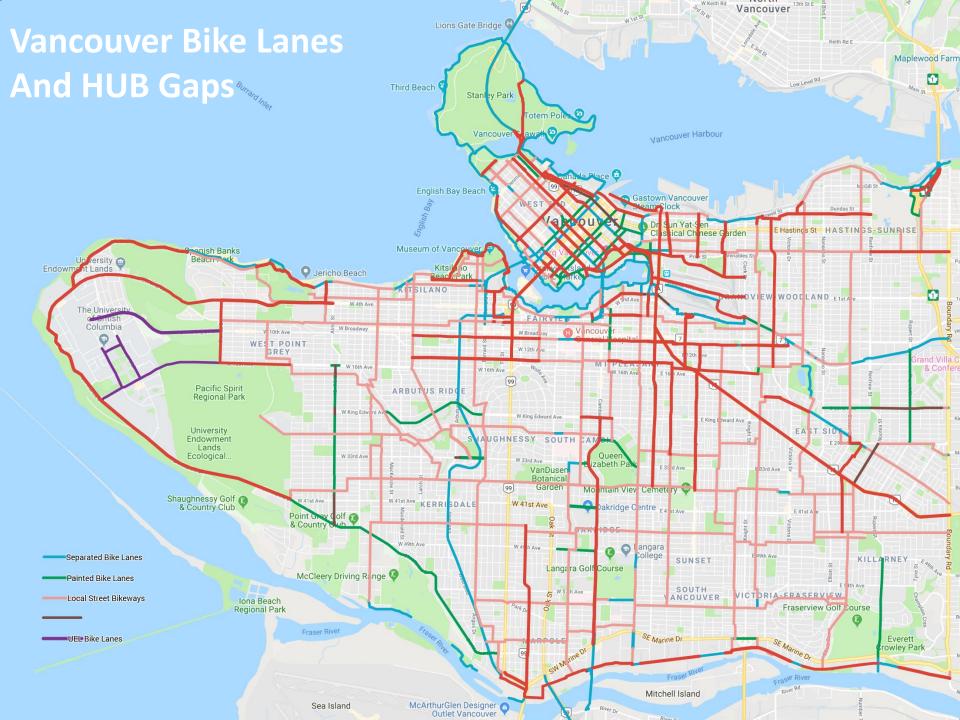
Recent City/Developer work – Plaza of Nations repainting



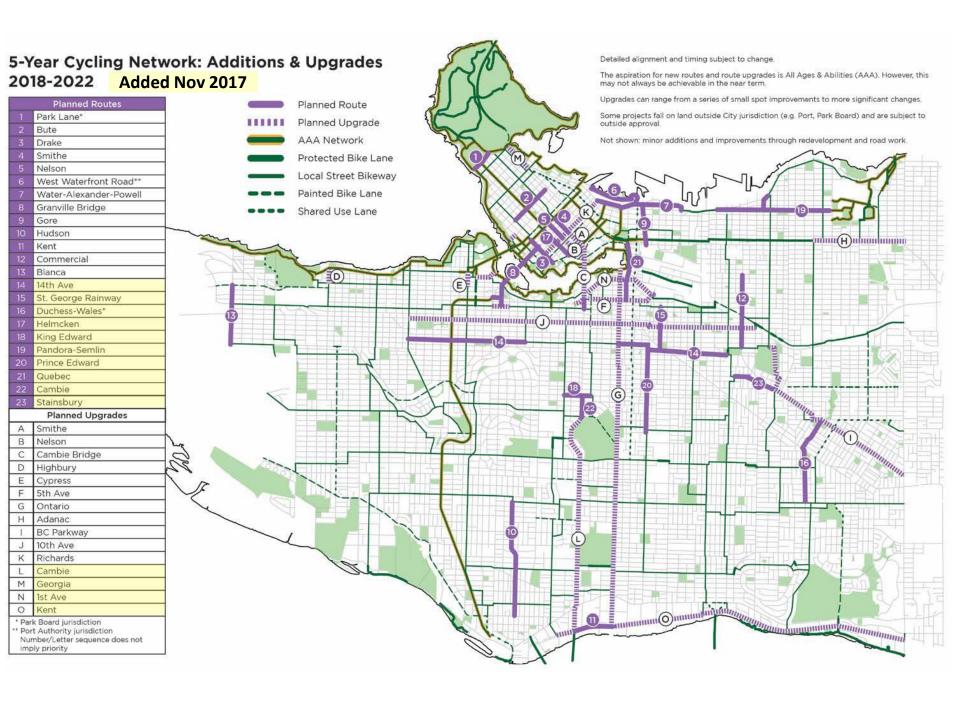


Appendices





Regional Bikeway Map



Translink Major Bikeway Network (MBN)

